# Welcome to Aviemore

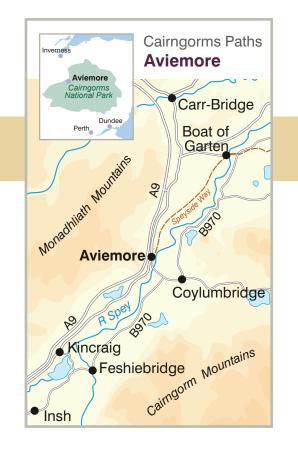
Nestled at the heart of Strathspey, Aviemore is a vibrant and exciting place to visit.

Aviemore is a great place to make connections and is a real hub for all sorts of outdoor activities.

But turn around and look in any direction and you'll see a backdrop of high mountains, forests and the River Spey. This makes the area around Aviemore a great place for wildlife.

So come and enjoy a walk.





For information on paths, local events, facilities and accommodation:

Aviemore: 01479 810930

Useful websites: www.aviemorecommunitycouncil.org www.visitcairngorms.com www.cairngorms.co.uk www.nature.scot www.nnr-scotland.org.uk


If you enjoyed using the 'Aviemore Paths leaflet' look out for other community paths leaflets to help you explore more of the Cairngorms National Park.

Photographs: © John Grierson and Richard Eldridge

**Cairngorms Paths** 

# Aviemore Paths







# **Aviemore Paths**

Starting in the centre of the village, paths lead out of the village with fine views, abundant wildlife and rich local history.

We hope the selection of walks in this leaflet whets your appetite to come back for more.





# A well connected place

Modern day Aviemore is situated between the A9 and the main Highland railway line. Prior to the arrival of the railways, Aviemore was little more than a farm and an inn.

This all changed with the arrival of the railways which brought tourists to enjoy the fresh air, high mountains and rivers.

Aviemore has grown to become a major Highland holiday resort and all year round destination with a wide range of winter and summer activities.

As one of the country's top ski areas and most popular summer holiday areas in the Highlands, Aviemore is 'alive' all year round.

The railway also brought changes to the forests of the area – where once logs were floated downstream, they were then loaded onto rail wagons for transport all over the world. The Strathspey Railway continues to preserve this railway heritage and runs steam trains from Aviemore through to Broomhill.


Aviemore has come a long way since its early start as a railway junction in the 19th century and the redevelopment of the resort since the start of the Millennium, has seen both residential and visitor numbers rising strongly again.

As a hub for rail, road and river, Aviemore has everything the modern visitor needs.

# **Stand fast Craigellachie**

Once the battle cry of the Clan Grant, Craigellachie is a wildlife haven that echoes with the rousing cries of the peregrine falcon and the mewing of buzzards.

A walk to the summit gives you one of the best views in the Park, taking in the vast Caledonian pine forest of Rothiemurchus and Glenmore encircled by the deep corries of the northern Cairngorms.



# **Aviemore Paths**

This leaflet has been developed in partnership with Aviemore and Vicinity Community Council and the Aviemore Business Association.



half mile

Lochan

Dubh

#### one kilometre

Based on Ordnance Survey mapping with the permission of the Controller of HMSO. © Crown Copyright 2022. All rights reserved. Ordnance Survey Licence Number 100040965. Text ©: CNPA 2022.



# **— — —** Viewpoint Trail

Climbing high above the woods this trail will take

# Woodland Trail

Taking in the lower part of the reserve the route

### Aviemore Orbital

A rich and varied trail taking in Milton Woods and some of Aviemore's hidden heritage. The section through the Dalfaber housing estate is not waymarked.

you around the rim of Craigellachie to one of the best views in the Park over Aviemore towards the Northern Corries. Times are there and back.

Rocky paths with prolonged, steep sections. Several uneven stages of bare rock and steps. Can be muddy in places after rainfall.



# 🗕 🗕 💻 Buzzard Trail

Climbing higher along the flanks of Craigellachie this trail gives great views down Strathspey and across to Meall a' Bhuachaille before returning by the old reservoir.

Rocky paths with sections of steep and rocky steps. Path can be narrow and muddy in places. Includes a stepping stone over a stream.



weaves its way through birch woods rich with flowers in the spring and summer.

Mostly smooth, surfaced path with a few uneven steep sections.



Lochan Trail

Starting at the entrance to the National Nature Reserve (the A9 underpass) this short trail takes you around the banks of Loch Puladdern.

Smooth, surfaced path with gentle gradients.



 $\frac{1}{2}$  miles / 800 m Allow ¼ hour

Earthy, gravel and tarmac paths with generally gentle, but occasionally moderate slopes. Firm with some moderate uneven sections, occasionally narrow. Two main road crossings. One short, stony, narrow, uneven section with drop into water.



 $3^{3}/_{4}$  miles / 6 km Allow 2<sup>1</sup>/<sub>2</sub> hours

 $\frac{3}{4}$  miles /

1.4 km

Allow

1/2 hour

🗕 🗕 💻 Riverside Park Trail

An easy loop through Riverside Park with views over the River Spey.

Smooth, surfaced path with gentle gradients.

