
Welcome to Nethy Bridge

Nethy Bridge is nestled on the edge of Abernethy Forest, in the heart of the Cairngorms National Park. The River Nethy runs through the centre of the village, with the mountains providing an impressive backdrop.



Walks













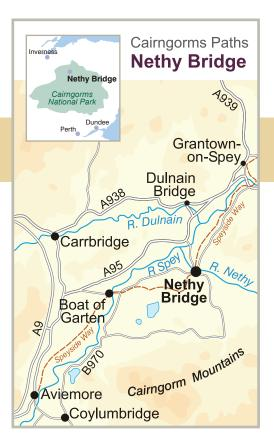
Nethy Bridge has a network of way-marked paths, including an all-abilities trail. The paths are generally low level and range from 1.5 to 5 miles in length.

The Speyside Way passes through Nethy, linking the village to both Boat of Garten and Grantown-on-Spey.

Before starting out on a walk, why not drop into the Explore Abernethy Visitor Centre to browse the displays and learn more about the history and wildlife on your chosen route?

Explore Abernethy

We are a small, voluntary organisation established in 1997 which aims to celebrate and promote the natural and cultural heritage of the village for visitors and local people alike. We rely on the generosity of funders, sponsors and donations to cover the on-going costs of maintaining the path network and Visitor Centre for all to enjoy.



For information on paths, local events, facilities and accommodation:

Explore Abernethy:

Nethy Bridge Visitor Centre Ranger: 07771 704440 communityranger@rspb.org.uk

Visitor Information Centres: Aviemore: 01479 810930 Grantown Museum: 01479 872478

Useful websites:

nethybridge.com visitcairngorms.com cairngorms.co.uk

If you enjoyed Nethy Bridge Paths then look out for other Community Path Leaflets to help you explore more of the Cairngorms National Park.

Cairngorms Paths

Nethy Bridge



Explore Abernethy





Abernethy Forest









Abernethy Forest has been widely exploited for timber over hundreds of years. Historically, pine had many uses including: shipbuilding, railway sleepers, construction and pitprops in mines.



Timber!







Forestry grew to be the area's second most important industry, after agriculture. Coulnakyle (near the Broomhill walk) was built in 1765 to a design by the architect John Adam and formed the centre of the forestry operations.

Regeneration







In 1855 a tree nursery was established on the edge of Dell Wood. Giant Wellingtonia trees and beech hedges still mark the entrance. Pine seed was gathered locally and grown to replant the forest.



The nursery closed in 1984 as natural regeneration exceeded replanting. It is now a National Nature Reserve and is managed for its conservation value by NatureScot and the RSPB.

The forest supports a wide variety of rare species such as capercaillie, Scottish crossbills and red squirrels. It is an important part of the mosaic of pine forest that stretches across the National Park. You can help our wildlife by keeping dogs on a lead when walking in the forest from March to August, during the breeding season.



The River







Abernethy means the mouth of the River Nethy and, as the name suggests the River Nethy meets the River Spey close to the village.

Water for power



Duack Sawmill was powered by water from a lade which ran along the King's Road. Built in 1860, the lade ran for half a mile from the Duack Burn to the Sawmill.

Water for transport





Before the mid-nineteenth century, the fast-flowing waters of the Rivers Nethy and Spey were used to float cut timbers from the forest to the sawmills or the coast. This was a hazardous and highly skilled operation for the men guiding rafts and loose logs downstream.

The Railway





In 1863 the railway arrived at Broomhill, and later at Nethy Bridge, bringing a faster, more efficient and more reliable means of transport for timber, livestock and visitors.

You can still see the station yard where great stacks of wood stood awaiting transport, just downstream of Nethy Bridge. Light railways were built to move timber to the railway mainline.

You can also still experience a trip behind a steam engine, as the Strathspey Railway reopened Broomhill Station in 2002. Combining a train trip and one of our way-marked walks is a great and 'green' way to get to and from Nethy Bridge. There is also a regular bus service.



If you enjoyed 'Exploring Abernethy' then look out for other community paths leaflets covering other parts of the National Park.

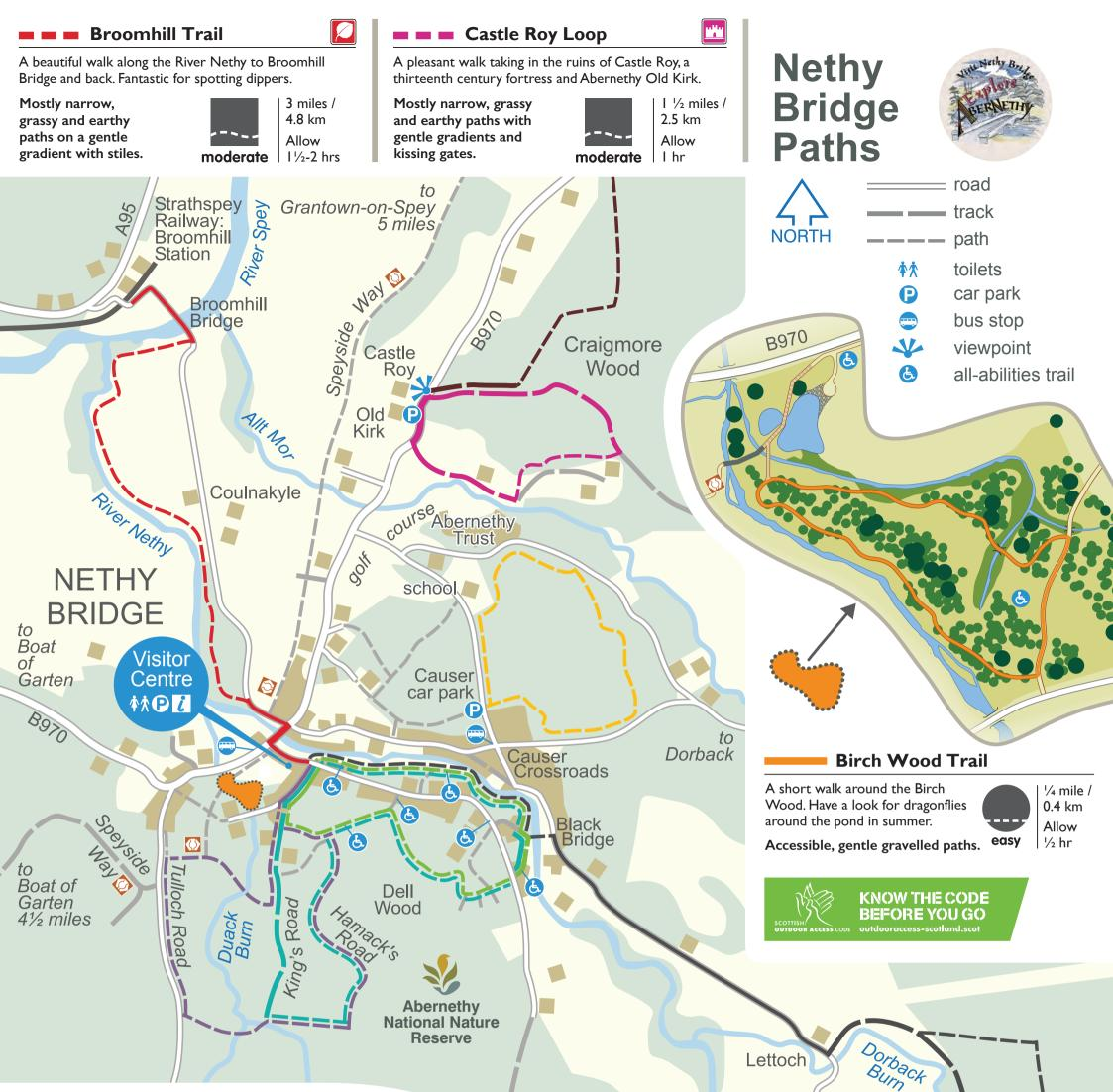
Picture Credits:

Front cover: 'Exploring Abernethy' © Sandy McCook. Welcome to Abernethy: 'Nethy Bridge and Cairngorms' © Sandy McCook.

Timber!: 'Victorian sawmill' © The Highland Council.

'Forest Regeneration' © Explore Abernethy.

'Red Squirrel' © SNH. The Railway: 'Broomhill Station' © H.Pollock/Strathspey Railway Company.



one mile

one kilometre

All rights reserved. Ordnance Survey Licence Number 100040965. Map, text and images © Abernethy 2019.



With stunning views of the Cairngorms, this walk winds its way through majestic pine forest. Keep your eyes open for red squirrels scampering between the trees.

Mostly gravel paths, some earthy paths on gentle gradients, path often wet and muddy with roots.



3 miles / 4.8 km Allow

 $1-1\frac{1}{2}$ hrs

moderate

Puggy Line Trail

Follow the old logging railway line on this circular route between the village and Tulloch Road.

Mostly narrow, earthy paths on gentle gradients, path often wet and muddy with roots.



21/2 miles / 4 km Allow l hr

Lettoch Trail

A scenic walk following the River Nethy upstream and through Lettoch Wood. A great route for spectacular views of the Cairngorms.

Mostly gentle paths on gravel or tarmac. Some sections narrow, earthy and muddy. Kissing gates and cattle grid. moderate | 1½-2½ hrs



5 miles / 8 km return Allow

Riverside Trail

Right in the heart of the village this beautiful walk up the River Nethy is a great place to spot dippers.

Mostly gravel paths, some earthy paths on gentle gradients, path often wet and muddy with roots.



I 1/2 miles / 1.6 km Allow l hr

= = Craigmore Trail

to Lurg

A challenging walk through picturesque woodland starting at Castle Roy. Join the Speyside Way at Boat of Balliefurth after 21/4 miles to return to Nethy.

A varied terrain, mostly earthy paths. Some fairly steep sections. Some sections may be muddy with stiles and kissing gates.



21/4 miles / 3.5 km Allow **strenuous** 3-4 hrs

Wilderness Trail

Take in the splendour of the pine forest and perhaps chance upon the old logging camp.

Mostly narrow, earthy paths on gentle gradients, path often wet and muddy with roots.



I1/2 miles / 1.6 km Allow moderate | 1 hr





River Nethy







